When the river runs dry: human and ecological values of dry riverbeds

Alisha L Steward^{1,2*}, Daniel von Schiller³, Klement Tockner⁴, Jonathan C Marshall¹, and Stuart E Bunn²

Temporary rivers and streams that naturally cease to flow and dry up can be found on every continent. Many other water courses that were once perennial now also have temporary flow regimes due to the effects of water extraction for human use or as a result of changes in land use and climate. The dry beds of these temporary rivers are an integral part of river landscapes. We discuss their importance in human culture and their unique diversity of aquatic, amphibious, and terrestrial biota. We also describe their role as seed and egg banks for aquatic biota, as dispersal corridors and temporal ecotones linking wet and dry phases, and as sites for the storage and processing of organic matter and nutrients. In light of these valuable functions, dry riverbeds need to be fully integrated into river management policies and monitoring programs. We also identify key knowledge gaps and suggest research questions concerning the values of dry riverbeds.

Front Ecol Environ 2012; 10(4): 202-209, doi:10.1890/110136 (published online 29 Mar 2012)

Rivers that intermittently cease to flow and "run dry" have been described as being more representative of the world's river systems than those with perennial flows (Williams 1988). These temporary rivers are a truly global phenomenon (Larned et al. 2010), and their spatial and temporal extent is likely to further increase resulting from the combined effects of altered land-use patterns, climate change, and increased water extraction for human uses (Meehl et al. 2007; Palmer et al. 2008). Dry riverbeds are defined as the channels (the area between river banks) of temporary rivers during the dry (flow cessation) phase that can be exposed during periods of drought. They are habitats in their own right and differ from adjacent riparian and other terrestrial habitats in their substrate composition, topography, microclimate, vegetation cover, inundation frequency, and biota (Kassas and Imam 1954; Coetzee 1969; Steward et al. 2011). Often considered to be harsh environments, dry riverbeds are subject to flow disturbances that

In a nutshell:

- Most river systems have reaches with temporary flow regimes and riverbeds that can remain dry for days to years at a time
- Dry riverbeds have important human and ecological values that are often overlooked by river and catchment managers
- Conceptual models of riverine landscapes that do not include dry riverbeds are incomplete, and thus lack relevance in many parts of the world

¹Queensland Department of Environment and Resource Management, Ecosciences Precinct, Brisbane, Queensland, Australia;
²Australian Rivers Institute, Griffith University, Brisbane, Queensland, Australia *(a.steward@griffith.edu.au);
³Catalan Institute for Water Research, Scientific and Technological Park of the University of Girona, Girona, Spain;
⁴Leibniz-Institute of Freshwater Ecology and Inland Fisheries, and Institute of Biology, Freie Universität Berlin, Berlin, Germany

mobilize, deposit, and scour bed sediments. They can also be exposed to intense solar radiation, wind, and extreme temperatures (Steward *et al.* 2011). Dry riverbeds may be devoid of vegetation; however, in arid regions, they can be where the greatest diversity and density of vegetation is found (Figure 1; Kassas and Imam 1954).

Although often linked with negative connotations, dry riverbeds are associated with a range of important societal and ecological values. Unfortunately, dry riverbeds have been largely ignored by aquatic and terrestrial ecologists, probably because they are perceived to be outside the domain of their respective disciplines. A temporary riverbed can be dry for much of the time and may only be "aquatic" for a brief period after a flood or a period of heavy rainfall. The role of dry riverbeds as habitats is "only beginning to be understood and is an exciting frontier, albeit it is still terra incognita" (Datry *et al.* 2011). This paper aims to advance the traditional view of temporary rivers by (1) recognizing dry riverbeds as important features in the landscape and (2) highlighting their ecological values and their importance to humans.

Dry riverbeds and landscape connectivity

Rivers expand and contract – longitudinally, laterally, and vertically – over time in response to their flow regimes (Stanley *et al.* 1997; Döring *et al.* 2007), and the greatest contraction is seen when the entire riverbed becomes dry. Headwater streams in temperate, subtropical, and tropical zones can cease to flow on a seasonal basis, leaving behind perennial pools in amongst dry sections of riverbed (Figure 2). Water in these systems can continue to flow beneath the riverbed, along subsurface routes. Dry riverbeds are not restricted to headwaters, however, and can also be found in the mid-reaches and lowlands of river networks (Figure 2). Many arid and semi-arid rivers can be dry along most of their length for

most of the time, except for the presence of isolated perennial pools (Figure 2). Although common in desert environments, dry riverbeds can be found in a wide range of ecosystems. For example, almost 50% of the network of the 2700-km-long Tagliamento River, an alpine river in northeast Italy, is temporary (Döring et al. 2007), whereas streams in Antarctica flow for several months and are dry for the remainder of the year (McKnight et al. 1999).

Dry riverbeds can be created or inundated by anthropogenic influences (Figure 2). Dams and weirs can intercept flow, drying riverbeds downstream. Alternatively, natural temporary rivers can become perennial as a result of constant flow releases from dams or weirs, or when water is discharged from mining operations or sewage-treatment plants (Hassan and Egozi 2001). Water extraction from rivers and groundwater during droughts can reduce river flows, causing riverbeds to dry (Holmes 1999; Palmer *et al.* 2008). Future

climate warming is predicted to increase the frequency of droughts in many regions (Meehl *et al.* 2007), increasing the temporal and spatial extent of dry riverbeds.

The drying of a riverbed represents a loss of longitudinal connectivity for aquatic biota as well as for physical aquatic processes throughout the river network (Figure 2). During a flow event, previously isolated populations





Figure 1. In arid regions, dry riverbeds may be where the most diverse and most dense vegetation is found, as shown in this aerial photograph of a dry river channel in the Lake Eyre Basin, Australia.

can be reconnected through both drift and the active dispersal of aquatic biota. Organic matter and nutrients are transported and processed downstream during this time. Although dry river reaches are barriers to aquatic downstream movement and processing, they are connected laterally to the riparian zone, floodplain, and adjacent terrestrial ecosystems. These surrounding areas provide dry

riverbeds with inputs of organic matter and nutrients, and can allow for the movement of terrestrial biota between them. Dry riverbeds are connected to subsurface waters and sediments below; they are also connected to the airspace above and can act as a corridor for aerial biota. A key knowledge gap regarding dry riverbeds in landscape ecology concerns how the spatial configuration and extent of dry riverbeds determine catchment-scale processes, such as the distribution of biota and the transfer of energy through food webs. Further knowledge gaps and research questions are presented in Table 1.

Values of dry riverbeds

Value to humans

Temporary rivers, streams, and dry riverbeds are widely recognized in human culture and language (Table 2), and feature in stories told by indigenous peoples around the world. In the Dreamtime stories of Australian Aboriginal people, Tiddalik the Frog drank all of the water, leaving the

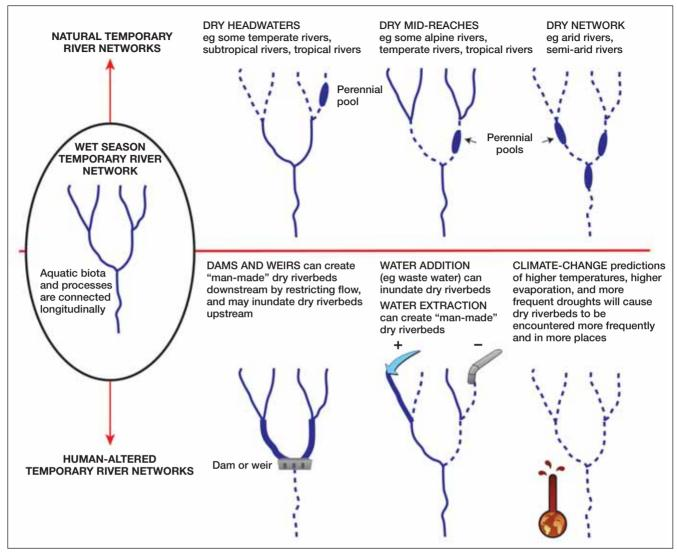


Figure 2. Dry riverbeds in a landscape context, showing examples of natural and human-altered temporary river networks. Hydrologic connectivity (flowing sections) is represented by solid lines; dashed lines represent disconnected (dry) sections. Perennial pools are indicated by ellipses. Conceptual model symbols are courtesy of the Integration and Application Network (ian.umces.edu/symbols/).

rivers dry. Dry riverbeds have also been popularized in modern Australian culture; for example, the annual Henley-on-Todd Regatta, which takes place in the arid zone of Australia's Northern Territory, is the world's only dry riverboat race, in which teams of "rowers" race each other along a dry riverbed (Figure 3a).

Dry riverbeds are a source of food and water. In Botswana, people "fish" for catfish aestivating in dry riverbeds. Water may be found by digging in dry water courses, and wells are often constructed within them (Jacobson *et al.* 1995). In Egypt, they are grazed by cattle and camels, medicinal plants are collected from them, and woody vegetation growing along the edges of the riverbed is harvested for fuel (Kassas and Imam 1954). Dry riverbeds can provide fertile substrates for agriculture. Fruit and vegetables are grown in the dry beds of the Ganges River in India (Hans *et al.* 1999) and in Egypt's Wadi Allaqi (Briggs *et al.* 1993); in Mediterranean Spain, it is common to find citrus orchards and other crops grow-

ing within dry riverbeds (Gómez et al. 2005). Gravel and sand are often extracted from dry riverbeds for building materials, and they are also places of recreation where people can camp, hunt, hike, ride, and enjoy nature.

Dry riverbeds are used as walking trails and vehicle tracks (Figure 3b), as car parks (Gómez *et al.* 2005), and as animal transportation routes. In Spain, shepherds once used dry riverbeds as migration corridors, and in 1993 it was estimated that more than 100 000 camels were herded along dry riverbeds from Sudan to Egypt to be sold at market (Briggs *et al.* 1993).

Unique biodiversity

Temporary rivers are characterized by frequent and intense disturbances and extreme environmental conditions. These features place strong selective pressure for the evolution of traits for the resistance and resilience of the biota to survive both wet and dry phases (Robson *et al.*)

2011). Indeed, the drying of pools in temporary river networks has been postulated to have led to the evolution of traits that first allowed aquatic vertebrates to leave the water and colonize the land (Romer 1958), and may have been the driving force in the evolution of desiccation resistance (Williams 2006). Temporary rivers host a unique combination of aquatic, amphibious, and terrestrial assemblages as a result of their wet and dry phases (Figure 3, c and d). Desiccation-resistant stages of aquatic biota are present in riverbed sediments during the dry phase and, conversely, inundation-resistant stages of terrestrial biota may be present during the wet phase. Amphibious and semiterrestrial biota may inhabit temporary rivers (Gibbs 1998), and a succession of biota can be observed during the transition from wet to dry phase. An initial "clean-up crew" of amphibious and terrestrial biota may consume any stranded aquatic matter, including dead and dying fish and aquatic invertebrates (Williams 2006). The terrestrial assemblages, such as invertebrates, that follow can be highly diverse, and differ from adjacent riparian and other terrestrial communities (Wishart 2000; Steward et al. 2011).

Dry riverbeds have been described as linear oases, containing vegetation that is richer than other types of desert habitat (Figure 1; Kassas and Imam 1954; Fossati *et al.* 1999). They also

provide important habitat for vertebrates; for example, riverbeds are the most heavily utilized vertebrate habitat in the southern Kalahari Desert in Africa, with ungulates moving in and out according to food availability (Mills and Retief 1984). Dry riverbeds can also provide abundant prey for mammals (Geffen *et al.* 1992), such that some predatory mammals are now regarded as semi-permanent inhabitants (Coetzee 1969). There is even fossil evidence that they once served as nesting grounds for sauropod dinosaurs (Kim *et al.* 2009).

Refuge for specialized aquatic biota

Dry riverbeds often act as egg banks for aquatic invertebrates and seed banks for aquatic plant, algal, fungal, and bacterial propagules (Williams 2006; Lake 2011). Some aquatic crustaceans live exclusively in temporary waters and require, or benefit from, a desiccation phase in order




Figure 3. Values of dry riverbeds: (a) cultural significance – the Henley-on-Todd Regatta (Todd River, Northern Territory, Australia); (b) vehicle transport route (Mitchell River, Queensland, Australia); (c) egg banks for aquatic biota, such as clam shrimp (Branchiopoda: Spinicaudata) (Northern Territory, Australia); (d) habitat for terrestrial biota, such as wolf spiders (Araneae: Lycosidae) (Northern Territory, Australia); (e) wildlife corridors (Tagliamento River, Friuli-Venezia Giulia, Italy); and (f) storage sites for organic matter, such as leaf litter (Riera de Fuirosos, Catalonia, Spain).

for their eggs or cysts to hatch (Figure 3c; Brendonck 1996). Other aquatic invertebrates take refuge in moist depressions, under woody debris and leaf litter, or in crevices under rocks, or they burrow into the riverbed itself (Chester and Robson 2011). Some fish species aestivate in dry riverbeds until they are rewetted (Berra and Allen 1989). Such a strategy may provide these fish with a competitive advantage over other fish species that recolonize from upstream, downstream, or lateral refugial pools when flow resumes.

Aquatic plants can have desiccation-resistant fragments – for example, tubers or seeds that persist during the dry phase and then grow or germinate when rewetted (Brock *et al.* 2003). Some algae have physiological attributes that allow them to resist desiccation for years, before reactivating and growing when the waters return. Cyanobacterial and algal taxa can survive within dried microbial biofilms that establish on hard substrates during

Table 2. Examples of words used throughout the world to describe dry riverbeds, temporary rivers, and temporary streams

Region	Word	Region	Word
Australia	Creek	Northern Africa and	Nahal
	Dharrang	the Middle East	Oued
	Koornong		Ued
	Gully		Ulja
	"Sand rivers"/		Vadi
	"rivers of sand"		Wadi
	Warrego	Russia	Balka
	Wundu		Ovrag
Brazil	Corixos		
	Vazantes	Somalia	Tug
	Voçoroca	South Africa	Donga
Greece	Cheimarros	Spain	Barranco
	Himaros		Cabuerco
	Xeropotamos		Colada
India	Nallah		Torrente
	Nullah		Rambla
	Rau	UK	Bourne
Italy	Fiumara		Sychnant
	Torrente		Winterbourne
Japan	Kare-sawa	US	Arroyo
	Kare-nagare		Gulch
Kenya	Lugga		Wash
Madagascar	Uadi	West Africa	Kouri
			Marigot

the wet phase (Robson *et al.* 2008), or as freeze-dried mats that naturally form during winter in the frozen riverbeds of Antarctica (McKnight *et al.* 1999).

Corridors for terrestrial biota

Dry riverbeds increase landscape connectivity by acting as migration and navigation corridors for biota (Figure 3e; Coetzee 1969). The channel typically contains few obstructions, such as trees, and the airspace above is clear for use by flying biota. Where isolated waterholes are present within the river network, animals can travel along the dry riverbeds to access water. Dry riverbeds can also aid in the dispersal of biota that inhabit human-altered environments, where surrounding areas are developed and block movement. The beds of shaded rivers may provide a moister microclimate and more herbaceous cover than adjacent open areas, and are therefore more suitable for the movement of organisms that have physiological constraints (Gibbs 1998); for example, in arid landscapes, the adult stages of aquatic insects may disperse along such corridors (Marshall et al. 2006).

Large amounts of organic matter may accumulate in dry riverbeds, and this can be colonized by a diverse and abundant array of terrestrial invertebrates. When deposits of organic matter are mobilized during the onset of water flow, this also allows for a mass dispersal of terrestrial biota. Rafting or drifting on floating organic matter is an

effective, long-distance dispersal mechanism that increases the likelihood of biota finding suitable habitat (Robson *et al.* 2008). This passive, mass scattering is particularly effective for weak dispersers, such as springtails and spiders, and may therefore be crucial for maintaining biological diversity along temporary river corridors.

Temporary ecotones linking wet and dry phases

A key characteristic of temporary rivers is that they are highly dynamic in space and time. The transition of a riverbed from an aquatic habitat to a terrestrial one represents a critical, but poorly explored, temporal ecotone. Dry riverbeds play an important role in the transfer of energy and materials between aquatic and terrestrial ecosystems. As a river dries, pioneer plants and animals colonize the riverbed, while aquatic species, including fish, insects, and algae, are consumed by terrestrial scavengers (Williams and Hynes 1976; Boulton and Suter 1986). The length of the dry phase influences ecological successions, and biotic communities in riverbeds may become increasingly more terrestrial with

time (Lake 2011). It can also determine the distribution of drought refuges for aquatic biota, such as permanent pools, in the landscape (Bunn *et al.* 2006). The rate of responses by aquatic invertebrates and microbes to rewetting, including taxa richness and density, will also be determined by the length of the preceding dry phase (Larned *et al.* 2007). When flow resumes, inundated terrestrial biota and accumulated detritus may provide a highly nutritious food source for newly colonizing aquatic species (Wishart 2000). By providing a temporal ecotone, dry riverbeds maintain the diversity of aquatic and terrestrial assemblages, regulate the transfer and transformation of energy and materials, and define the resilience of the system.

Storage and processing of organic matter and nutrients

Few studies have considered the importance of organic matter and nutrient processing that occurs in dry riverbeds (Larned *et al.* 2010). As with soils, dry riverbeds show little hydrologic transport and tight cycling of materials, and are therefore highly retentive of organic matter and nutrients (Wagener *et al.* 1998). Microbial activity is reduced in dry riverbeds, resulting from the physiological effects, reduced diffusion of soluble substrates, and low microbial mobility associated with low water availability (Amalfitano *et al.* 2008). Consequently, dry riverbeds exhibit low rates of organic matter mineralization and

Panel 1. Case study - dry riverbeds and monitoring and assessment programs

The unpredictability of flows along dry riverbeds has been recognized as a challenge for environmental monitoring (Sheldon 2005). In 2005, Australia's Queensland Ambient Biological Monitoring and Assessment Program was hampered by long-term drought and the scarcity of surface water within Queensland's river network. The Program targeted two regions for assessing river condition: Western Cape and Gulf Freshwater Biogeographic Province and South East Queensland Freshwater Biogeographic Province (Figure 4; Steward 2007). Aquatic macroinvertebrates were used as biological indicators of river health. Each province was divided into 35 cells, and sites were randomly selected for sampling from within each cell. In the Western Cape and Gulf Province, three cells, each measuring approximately 1000 km², could not be sampled because of the lack of water within them. Likewise, in the South East Queensland Province, six cells, each measuring approximately 250 km², could not be sampled. In each case, many potential sites per cell were visited, but every site was dry. Researchers with the Program could not report on the health of the entire river network but only on the infrequent wet reaches. Thus, results were not representative of the entire network. This can lead to inconsistency, par-

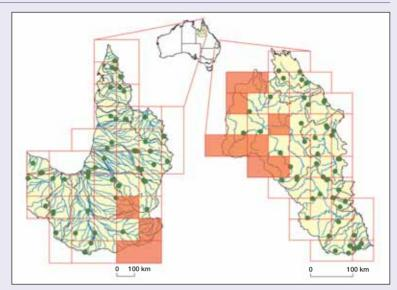


Figure 4. Riverine monitoring sites (green circles) in (left) the Western Cape and Gulf Freshwater Biogeographic Province and (right) South East Queensland Freshwater Biogeographic Province in Queensland, Australia. Each province was divided into 35 sampling cells. Completely dry sampling cells are identified by red squares.

ticularly if some sites are sampled at one time but not at another, because they are dry. The size of the wet river network also changes between reporting periods – this is rarely communicated. Robson et al. (2011) suggested sampling drought refuges for aquatic invertebrates during the dry phase as a potential solution. Problems remain even with this approach, such as sampling itself depleting the supply of future colonists, variable taxonomic composition in refuges resulting from stochastic founder effects, and strong biotic interactions. Additionally, drought refuges have a variable and patchy distribution at landscape scales. To overcome this problem, we argue that aquatic and terrestrial indicators could be included in the sampling criteria, to make an assessment of the entire river network, thereby representing both wet and dry reaches. Terrestrial indicators are currently being studied for this purpose.

increased relative importance of abiotic mineralization processes, such as photodegradation (Dieter *et al.* 2011) or the disruption of soil aggregates and the rupture of cell walls through drying (Borken and Matzner 2009).

The oxygenated environment within dry riverbeds favors aerobic over anaerobic nitrogen and phosphorus transformation processes (Baldwin and Mitchell 2000). Despite low microbial activity, nitrification is enhanced and denitrification is restricted to anaerobic areas, leading to the accumulation of mineral nitrogen (Austin and Strauss 2011). Extended sediment exposure leads to phosphorus release through mineral aging (Baldwin and Mitchell 2000). Microbial mortality during sediment drying releases large amounts of nitrogen and phosphorus (Amalfitano et al. 2008). Nutrients may be further stored as precipitated solutes through evaporation (McLaughlin 2008). Moreover, temporary rivers that run through forested areas receive a substantial input of leaf litter from riparian vegetation as a result of water stress during the dry phase (Figure 3f; Acuña et al. 2007). As a consequence, large amounts of organic matter and nutrients accumulate in the riverbed, ready to fuel river metabolism at the biogeochemically important moment of flow resumption (McClain et al. 2003).

Conclusions

Dry riverbeds have numerous ecological values and play important roles among humans. Research on the dry phase of temporary rivers is a novel concept (Datry *et al.* 2011), despite the prevalence of dry riverbeds throughout the world and the unique biotic assemblages that they contain. Researchers have only just begun to examine these important habitats, and yet many more perennial rivers are being turned into temporary ones as a result of water abstraction or changes in land use and climate. There is much we do not know about the likely effects of these changes – for instance, will "anthropogenic" dry riverbeds have the same values as natural ones? Do changing flow regimes increase the susceptibility of temporary rivers to invasions by exotic species?

Temporary river systems are under threat because their societal and ecological values are poorly recognized. Livestock trampling, overgrazing, weed infestation, and human uses, such as their use as roadways, can impact and damage dry riverbeds. Temporary rivers in some urban settings have been covered altogether by roads and now represent some of the most important avenues of these cities (eg the famous "Ramblas" in Barcelona, Spain).

Other dry riverbeds have been inundated as a result of construction of dams or weirs (eg Wadi Allagi in Egypt; Briggs et al. 1993), or by wastewater discharged from mining operations (eg coal seam gas effluent) or sewage-treatment plants (Hassan and Egozi 2001). One major reason that dry riverbeds and temporary rivers are at risk of degradation is because they are not recognized in most river management policies; as a result, they are rarely considered in river health monitoring and assessment programs (see Panel 1). For example, draft guidelines developed for the US Environmental Protection Agency Clean Water Act will fail to protect small temporary rivers, including dry riverbeds that do not meet certain criteria (US EPA 2011). Dry riverbeds are also ignored in European water legislation (eg European Union Water Framework Directive; European Commission 2000).

In order to safeguard the many valuable aspects we have identified here, the protection of dry riverbed habitats should be incorporated into biodiversity and conservation planning. Furthermore, the health of these ecotones should be monitored and assessed through the use of appropriate indicators, in the same way that indicators are currently used to monitor and assess the health of aquatic ecosystems. Dry- and wet-phase river assessment could then be combined when reporting on the health of the entire river network. Most importantly, dry riverbeds must be incorporated into government policy and legislation. We need to recognize dry riverbeds as important elements of temporary rivers – that is, as habitats in their own right.

Acknowledgements

ALS was funded by the Queensland Department of Environment and Resource Management and Tropical Rivers and Coastal Knowledge (TRaCK; www.track. gov.au). TRaCK received major funding for its research from the Australian Government's Commonwealth Environment Research Facilities initiative; the Australian Government's Raising National Water Standards Programme; Land and Water Australia; and the Queensland Government's Smart State Innovation Fund. Additional support was provided from the European Union through the Mediterranean Intermittent River ManAGEment (MIRAGE) project (ref: FP7 ENV 2007 1; www.mirage-project.eu). DvS was funded by a laCaixa-DAAD fellowship and a post-doctoral contract within the MIRAGE project. We thank A Boulton, S Lake, and B Timms for useful discussions about dry riverbeds, as well as C Schulz and B Cook for comments on the manuscript. Image in Figure 3a was reproduced with permission from www.henleyontodd.com.au courtesy of D Logan.

References

Acuña V, Giorgi A, Muñoz I, et al. 2007. Meteorological and riparian influences on organic matter dynamics in a forested Mediterranean stream. J N Am Benthol Soc 26: 54–69.

Amalfitano S, Fazi S, Zoppini A, et al. 2008. Responses of benthic

- bacteria to experimental drying in sediments from Mediterranean temporary rivers. *Microbial Ecol* **55**: 270–79.
- Austin BJ and Strauss EA. 2011. Nitrification and denitrification response to varying periods of desiccation and inundation in a western Kansas stream. *Hydrobiologia* **658**: 183–95.
- Baldwin DS and Mitchell AM. 2000. The effects of drying and reflooding on the sediment and soil nutrient dynamics of lowland river–floodplain systems: a synthesis. *Regul River* 16: 457–67.
- Berra TM and Allen GR. 1989. Burrowing, emergence, behavior, and functional morphology of the Australian salamanderfish, *Lepidogalaxias salamandroides*. *Fisheries* 14: 2–10.
- Borken W and Matzner E. 2009. Reappraisal of drying and wetting effects on C and N mineralization and fluxes in soils. *Global Change Biol* 15: 808–24.
- Boulton AJ and Suter PJ. 1986. Ecology of temporary streams an Australian perspective. In: De Deckker P and Williams WD (Eds). Limnology in Australia. Melbourne, Australia, and Dordrecht, Netherlands: CSIRO/Dr W Junk.
- Brendonck L. 1996. Diapause, quiescence, hatching requirements: what we can learn from large freshwater branchiopods (Crustacea: Branchiopoda: Anostraca, Notostraca, Conchostraca). Hydrobiologia 320: 85–97.
- Briggs J, Dickinson G, Murphy K, et al. 1993. Sustainable development and resource management in marginal environments: natural resources and their use in the Wadi Allaqi region of Egypt. Appl Geogr 13: 259–84.
- Brock MA, Nielsen DL, Shiel RJ, et al. 2003. Drought and aquatic community resilience: the role of eggs and seeds in sediments of temporary wetlands. Freshwater Biol 48: 1207–18.
- Bunn SE, Thoms MC, Hamilton SK, and Capon SJ. 2006. Flow variability in dryland rivers: boom, bust and the bits in between. *River Res Appl* 22: 179–86.
- Chester ET and Robson BJ. 2011. Drought refuges, spatial scale and recolonisation by invertebrates in non-perennial streams. Freshwater Biol 56: 2094–2104.
- Coetzee CG. 1969. The distribution of mammals in the Namib Desert and adjoining inland escarpment. *Scient Pap Namib Desert Res Stn* **40**: 23–36.
- Datry T, Arscott D, and Sabater S. 2011. Recent perspectives on temporary river ecology. *Aquat Sci* **73**: 453–57.
- Dieter D, von Schiller D, García-Roger EM, et al. 2011. Preconditioning effects of intermittent stream flow on leaf litter decomposition. Aquat Sci 73: 599–609.
- Döring M, Uehlinger U, Rotach A, *et al.* 2007. Ecosystem expansion and contraction dynamics along a large alpine alluvial corridor (Tagliamento River, northeast Italy). *Earth Surf Proc Land* **32**: 1693–1704.
- European Commission. 2000. Establishing a framework for community action in the field of water policy. Luxembourg City, Luxembourg: European Commission. Directive 2000/60/EC.
- Fossati J, Pautou G, and Peltier J-P. 1999. Water as resource and disturbance for wadi vegetation in a hyperarid area (Wadi Sannur, Eastern Desert, Egypt). *J Arid Environ* **43**: 63–77.
- Geffen E, Hefner R, Macdonald DW, and Ucko M. 1992. Habitat selection and home range in the Blanford's fox, *Vulpes cana*: compatibility with the resource dispersion hypothesis. *Oecologia* 91: 75–81.
- Gibbs JP. 1998. Amphibian movements in response to forest edges, roads, and streambeds in southern New England. J Wildlife Manage 62: 584–89.
- Gómez R, Hurtado I, Suárez ML, and Vidal-Abarca MR. 2005. Ramblas in south-east Spain: threatened and valuable ecosystems. *Aquat Conserv* 15: 387–402.
- Hans RK, Farooq M, Suresh Babu G, et al. 1999. Agricultural produce in the dry bed of the River Ganga in Kanpur, India a new source of pesticide contamination in human diets. Food Chem Toxicol 37: 847–52.
- Hassan MA and Egozi R. 2001. Impact of wastewater discharge on

- the channel morphology of ephemeral streams. Earth Surf Proc Land 26: 1285–1302.
- Holmes NTH. 1999. Recovery of headwater stream flora following the 1989–1992 groundwater drought. *Hydrol Process* 13: 341–54.
- Jacobson PJ, Jacobson KN, and Seely MK. 1995. Ephemeral rivers and their catchments: sustaining people and development in western Namibia. Windhoek, Namibia: Desert Research Foundation of Namibia.
- Kassas M and Imam M. 1954. Habitat and plant communities in the Egyptian Desert: III. The wadi bed ecosystem. *J Ecol* 42: 424–41.
- Kim SB, Kim Y-G, Jo HR, et al. 2009. Depositional facies, architecture and environments of the Sihwa Formation (Lower Cretaceous), mid-west Korea, with special reference to dinosaur eggs. Cretaceous Res 30: 100–26.
- Lake PS. 2011. Drought and aquatic ecosystems: effects and responses. Chichester, UK: Wiley-Blackwell.
- Larned ST, Datry T, Arscott DB, and Tockner K. 2010. Emerging concepts in temporary-river ecology. Freshwater Biol 55: 717–38.
- Larned ST, Datry T, and Robinson CT. 2007. Invertebrate and microbial responses to inundation in an ephemeral river reach in New Zealand: effects of preceding dry periods. Aquat Sci 69: 554–67.
- Marshall JC, Sheldon F, Thoms M, and Choy S. 2006. The macroinvertebrate fauna of an Australian dryland river: spatial and temporal patterns and environmental relationships. *Mar Freshw Res* **57**: 61–74.
- McClain ME, Boyer EW, Dent CL, et al. 2003. Biogeochemical hot spots and hot moments at the interface of terrestrial and aquatic ecosystems. Ecosystems 6: 301–12.
- McKnight DM, Niyogi DK, Alger AS, et al. 1999. Dry valley streams in Antarctica: ecosystems waiting for water. *BioScience* **49**: 985–96.
- McLaughlin C. 2008. Evaporation as a nutrient retention mechanism at Sycamore Creek, Arizona. *Hydrobiologia* **603**: 241–52.
- Meehl GA, Stocker TF, Collins WD, et al. 2007. Global climate projections. In: Solomon S, Qin D, Manning M, et al. (Eds). Climate change 2007: the physical science basis. Contribution of Working Group I to the Fourth Assessment Report of the Intergovernmental Panel on Climate Change. Cambridge, UK, and New York, NY: Cambridge University Press.

- Mills MGL and Retief PF. 1984. The response of ungulates to rainfall along the riverbeds of the southern Kalahari 1972–1982. *Koedoe* 27: 129–41.
- Palmer MA, Reidy Liermann CA, Nilsson C, et al. 2008. Climate change and the world's river basins: anticipating management options. Front Ecol Environ 6: 81–89.
- Robson BJ, Chester ET, and Austin CM. 2011. Why life history information matters: drought refuges and macroinvertebrate persistence in non-perennial streams subject to a drier climate. *Mar Freshwater Res* **62**: 801–10.
- Robson BJ, Matthews TG, Lind PR, and Thomas NA. 2008. Pathways for algal recolonization in seasonally-flowing streams. *Freshwater Biol* **53**: 2385–2401.
- Romer AS. 1958. Tetrapod limbs and early tetrapod life. *Evolution* 12: 365–69.
- Sheldon F. 2005. Incorporating natural variability into the assessment of ecological health in Australian dryland rivers. Hydrobiologia 552: 45–56.
- Stanley EH, Fisher SG, and Grimm NB. 1997. Ecosystem expansion and contraction in streams. *BioScience* 47: 427–35.
- Steward AL. 2007. Ambient Biological Monitoring and Assessment Program (ABMAP) 2005 report. Brisbane, Australia: Queensland Department of Natural Resources and Water Aquatic Ecosystems. Technical Report No 55.
- Steward AL, Marshall JC, Sheldon F, et al. 2011. Terrestrial invertebrates of dry riverbeds are not simply subsets of riparian assemblages. Aquat Sci 73: 551–66.
- US EPA (US Environmental Protection Agency). 2011. Guidance to identify waters protected by the Clean Water Act. http://water.epa.gov/lawsregs/guidance/wetlands/CWAwaters_guidesum.cfm. Viewed 3 Jun 2011.
- Wagener SM, Oswood MW, and Schimel JP. 1998. Rivers and soils: parallels in carbon and nutrient processing. *BioScience* 48: 104–08.
- Williams DD. 2006. The biology of temporary waters. New York, NY: Oxford University Press.
- Williams DD and Hynes HBN. 1976. The ecology of temporary streams. I. The faunas of two Canadian streams. *Int Rev Ges Hydrobio* 61: 761–87.
- Williams WD. 1988. Limnological imbalances: an antipodean viewpoint. Freshwater Biol 20: 407–20.
- Wishart MJ. 2000. The terrestrial invertebrate fauna of a temporary stream in southern Africa. Afr Zool 35: 193–200.

TAKE THIS JOURNAL TO YOUR LIBRARIAN, PLEASE Are you enjoying this issue of Frontiers? If your library had a subscription, colleagues and students could enjoy it too. Please consider recommending Frontiers in Ecology and the Environment to your library. Clip or copy the form below. Thank you for your support. Library Recommendation Form To Acquisition Librarian, Serials From Dept Signature Date I recommend the library subscribe to: Frontiers in Ecology and the Environment (ISSN 1540-9295) To request a free sample issue of Frontiers in Ecology and the Environment, email Eric Gordon at eric@esa.org. Order Frontiers by contacting ESA Headquarters at (202) 833-8773, online at www.esa.org, or through your subscription agent.